

REVISION DESCRIPTION

PRELIMINARY SKETCH PLAN - FOR FEEDBACK

DATE

08.11.2023

DRAWN BY



PROJECT INFORMATION

Project: Coona Community Garden Grow Group

Project Address: 24-26 Robertson Street, Coonabarabran, NSW, 2357

DP + Lot Number: Lot 8, Section 4, DP 758281

Site area: 1817.34m² (approx.)

DWG - 00: COVER PAGE

DATE: 08.11.2023
SCALE: NTS @ A3

SCALE: NTS @ A3
REVISION: A





PHOTO 1: STREET VIEW FROM ROBERTSON STREET. SOURCE: GOODLE STREET VIEW



PHOTO 2: LOOKING NORTH EAST TOWARDS FRONT BOUNDARY. WOOLWORTHS IN THE BACKGROUND AND COUNCIL SEWER PUMP STATION TO SOUTH EAST



PHOTO 3: LOOKING NORTH WEST BEYOND BACK BOUNDARY TO GULLY WITH LOTS OF WEEDS AND SOME LOVELY NATIVE TREES AS A GREEN BACKDROP TO THE GARDEN



REVISION DESCRIPTION

PRELIMINARY SKETCH PLAN - FOR FEEDBACK

DATE

08.11.2023

DRAWN BY

PHOTO 4: PANORAMA FROM BEHIND BACK BOUNDARY SHOWING RIVER ON LEFT (NORTH WEST), STREET TO NORTH EAST AND NEIGHBOURING PROPERTY TO SOUTH EAST



PROJECT INFORMATION

Project: Coona Community Garden Grow Group

Project Address: 24-26 Robertson Street, Coonabarabran, NSW, 2357

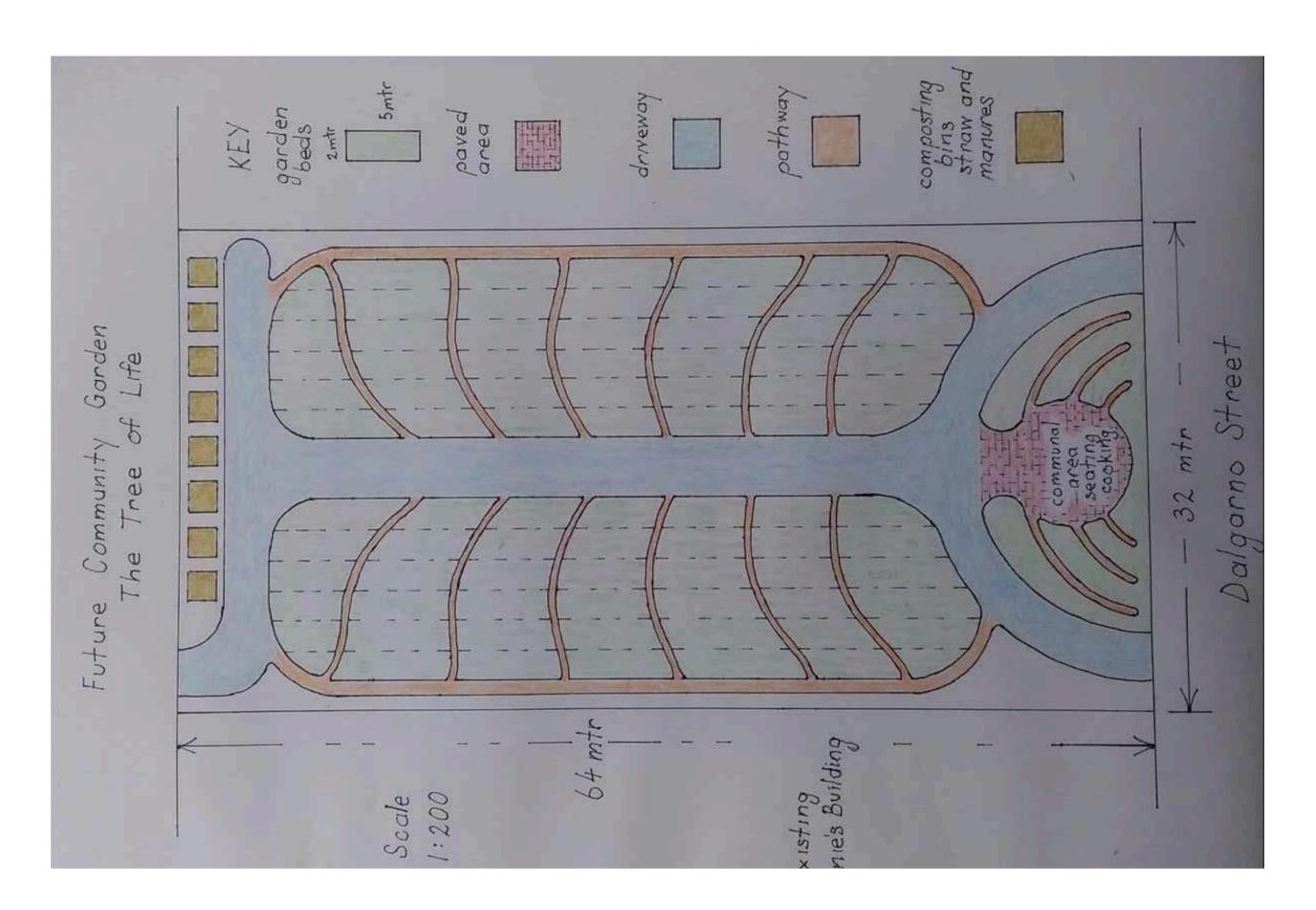
DP + Lot Number: Lot 8, Section 4, DP 758281

Site area: 1817.34m² (approx.)

DWG - 01: SITE PHOTOS

DATE: 08.11.2023

SCALE: NTS @ A3





PROJECT INFORMATION

Project: Coona Community Garden Grow Group

Project Address: 24-26 Robertson Street, Coonabarabran, NSW, 2357

DP + Lot Number: Lot 8, Section 4, DP 758281

Site area: 1817.34m² (approx.)

 REVISION
 DESCRIPTION
 DATE
 DRAWN BY

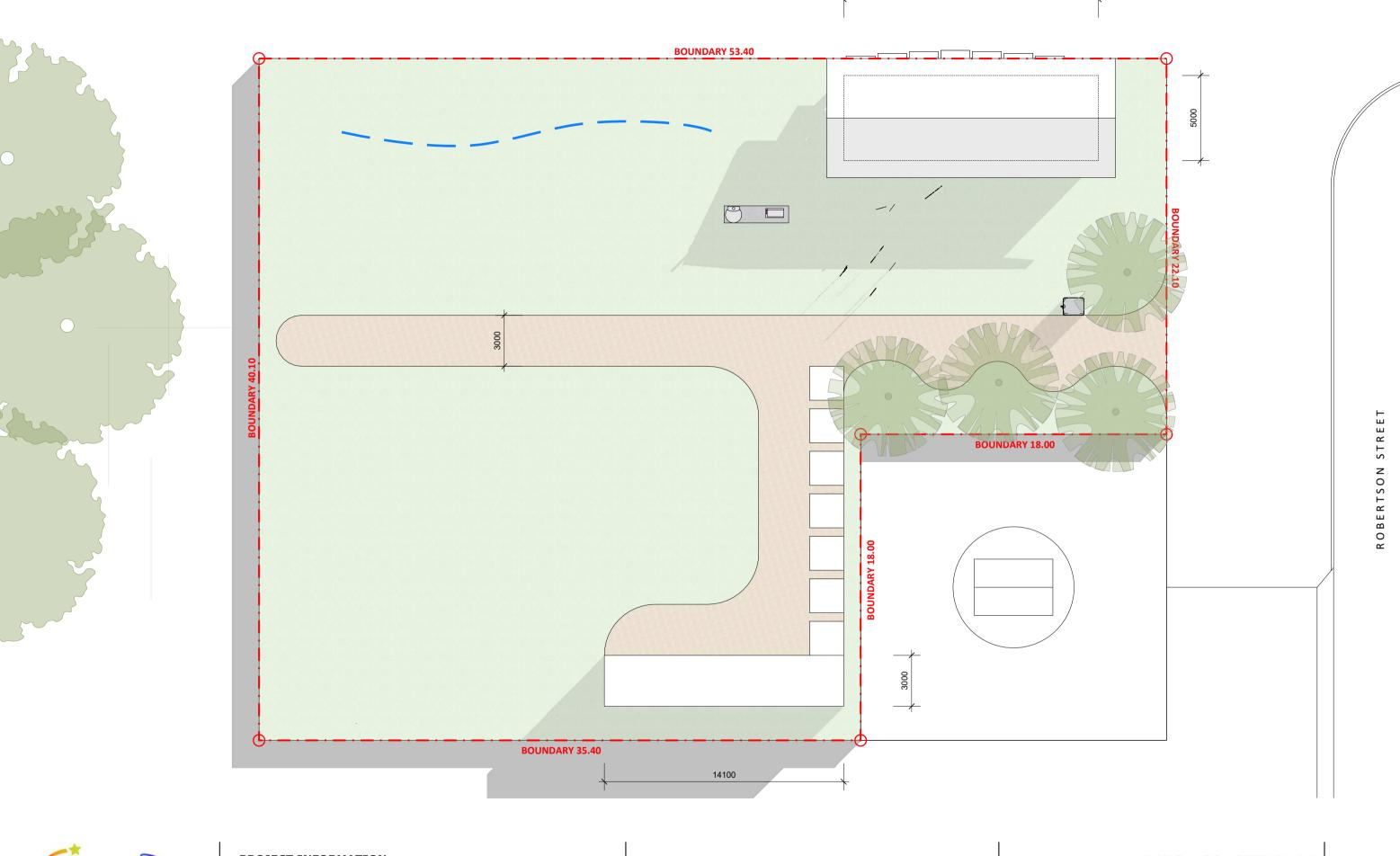
 A
 PRELIMINARY SKETCH PLAN - FOR FEEDBACK
 08.11.2023
 BE

DWG - 02: SITE PLAN V1 (BRETT)

DATE: 08.11.2023
SCALE: NTS @ A3

SCALE: NTS @ A3
REVISION: A







PROJECT INFORMATION

Project: Coona Community Garden Grow Group

Project Address: 24-26 Robertson Street, Coonabarabran, NSW, 2357

DP + Lot Number: Lot 8, Section 4, DP 758281

Site area: 1817.34m² (approx.)

 REVISION
 DESCRIPTION
 DATE
 DRAWN BY

 A
 PRELIMINARY SKETCH PLAN - FOR FEEDBACK
 08.11.2023
 KS

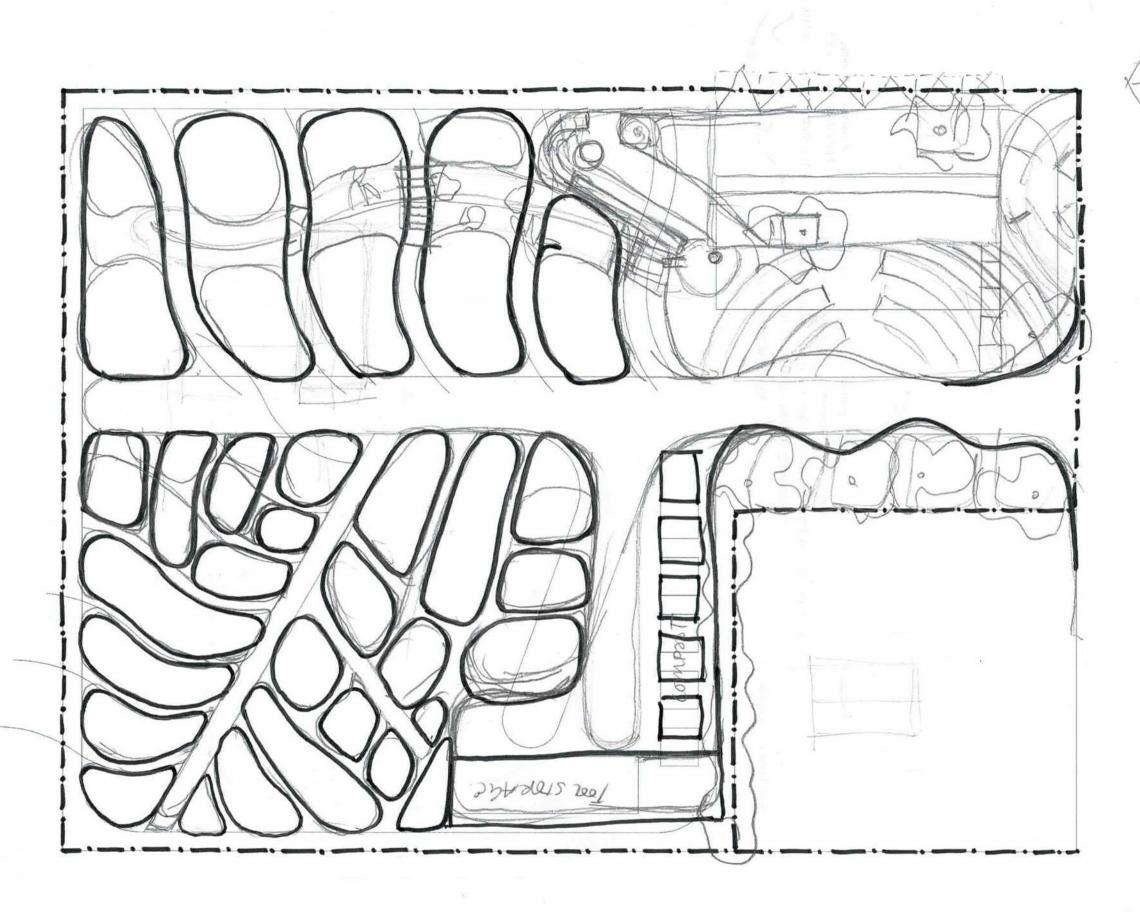
15000

DWG - 02: SITE PLAN

DATE: 08.11.2023 SCALE: 1:200 @ A3

SCALE: 1:200 @ A







PROJECT INFORMATION

Project: Coona Community Garden Grow Group

Project Address: 24-26 Robertson Street, Coonabarabran, NSW, 2357

DP + Lot Number: Lot 8, Section 4, DP 758281

Site area: 1817.34m² (approx.)

REVISION DESCRIPTION

A PRELIMINARY SKETCH PLAN - FOR FEEDBACK

DATE DR 08.11.2023 KS

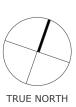
DRAWN BY


DWG - 02: SITE PLAN V2 (KALYNA)

DATE:

08.11.2023

SCALE: 1:200 @ A3









SHADE THAT GROWS!



INTERESTING AND DYNAMIC STRUCTURES AT A COUPLE OF STRATEGIC LOCATIONS IN THE GARDEN WITH MORE WEATHER RESISTANCE





SHARED SPACE COULD BE LIGHTWEIGHT CONSTRUCTION AND FEEL MORE OPEN WITH FRAMED CONSTRUCTION AND A TRANSLUCENT



CELEBRATING RAIN. HERE THE GUTTER FALLS TO A CHAIN, THEN TO A POND AND OVERFLOWS INTO A BIOSWALE



ACCESSIBLE CONNECTION TO THE GARDEN

SHARED COMMUNITY SPACE/ POTTING SHED, INDOOR/OUTDOOR EATING WITH GOOD VISUAL AND

PROJECT INFORMATION

Project: Coona Community Garden Grow Group

Project Address: 24-26 Robertson Street, Coonabarabran, NSW, 2357

DP + Lot Number: Lot 8, Section 4, DP 758281

Site area: 1817.34m² (approx.)

 REVISION
 DESCRIPTION
 DATE
 DRAWN BY

 A
 PRELIMINARY SKETCH PLAN - FOR FEEDBACK
 08.11.2023
 KS

DWG-05: DESIGN INTENT STRUCTURE

DATE: 08.11.2023

SCALE: NTS @ A3







PROVISION FOR OUTDOOR COOKING AND PIZZA OVEN




YARNING CIRCLE WITH FIRE PIT WITH MORE ORNAMENTAL/SENSORY PLANTING



POSSIBLE DETAIL OF RAISED PLANTER WITH INTEGRATED SEATING



PLANTED OUTDOOR SHARING TABLE



POTENTIAL FOR YARNING CIRCLE TO BE MORE OF AN INTEGRATED LANDSCAPE ELEMENT. NOTE REQUIRES EARTHWORKS AND LAWN MAINTENANCE



PROJECT INFORMATION

Project: Coona Community Garden Grow Group

Project Address: 24-26 Robertson Street, Coonabarabran, NSW, 2357

DP + Lot Number: Lot 8, Section 4, DP 758281

Site area: 1817.34m² (approx.)

REVISION DESCRIPTION A PRELIMINARY SKETCH PLAN - FOR FEEDBACK DATE OBA11.2023 DWG-06: DESIGN INTENT GATHERING

DATE: 08.11.2023
SCALE: NTS @ A3





BIOSWALE IN LOW SECTION OF THE SITE WITH NATIVE PLANTING AND ROCKS. BIOSWALE WILL STORE AND FILTER RUNOFF AND DRAINAGE FROM BUILDINGS. AFTER TREATMENT THE WATER IS STORED IN AN UNDERGROUND TANK FOR GARDEN IRRIGATION



PROJECT INFORMATION

Project: Coona Community Garden Grow Group

Project Address: 24-26 Robertson Street, Coonabarabran, NSW, 2357

DP + Lot Number: Lot 8, Section 4, DP 758281

Site area: 1817.34m² (approx.)

REVISION DESCRIPTION

A PRELIMINARY SKETCH PLAN - FOR FEEDBACK

DATE DRAWN BY 08.11.2023 KS

DWG-06: DESIGN INTENT BIOSWALE

SCALE:

DATE: 08.11.2023

NTS @ A3

REVISION: A









THE COMMUNITY GARDEN TO HAVE A BEAUTIFUL SHAPE - REMNISCENT OF BRETT'S ORIGINAL DESIGN INTENT





LAYERED FOOD FOREST INCORPORATING COMPANION PLANTING



SOME GARDEN BEDS CLOSE TO THE GROUND. GROWING STRUCTURES AND SHADE TREES THROUGHOUT



SOME AREAS OF ORNAMENTAL PLANTING AND PLACES TO SIT AND TAKE IT IN



SEATING PLATFORMS WHICH PROVIDE DUAL USE FOR STORAGE, TRANSPLANTING, REPOTTING IN THE FEILD



GROW STRUCTURES, THIS ONE IN LITTLE TIMOR STREET, COONABARABRAN. USE RECYCLED MATERIALS WHERE POSSIBLE



PROJECT INFORMATION

Project: Coona Community Garden Grow Group

Project Address: 24-26 Robertson Street, Coonabarabran, NSW, 2357

DP + Lot Number: Lot 8, Section 4, DP 758281

Site area: 1817.34m² (approx.)

REVISION DESCRIPTION

PRELIMINARY SKETCH PLAN - FOR FEEDBACK

DATE DRAWN BY 08.11.2023

DWG-07: DESIGN INTENT GARDEN

DATE: 08.11.2023

SCALE: NTS @ A3